



#### **PROJECT NUMBER: 3ie TW4/1010**

#### TITLE: IMPROVING FOOD SECURITY THROUGH THE INTRODUCTION OF NEW SEED VARIETIES

#### SUB-TITLE: WHICH MODALITIES ARE MOST COST-EFFFECTIVE IN PROMOTING USE OF NEW SEED VARIETIES?

#### PICTORIAL FIELD REPORT OF THE MIDLINE SURVEYS

June, 2016

Principal Investigators: Dr. Mercy W. Kamau (Lead), <u>mkamau@tegemeo.org</u> Dr. Fred Bagamba, <u>fbagamba@caes.mak.ac.ug</u>

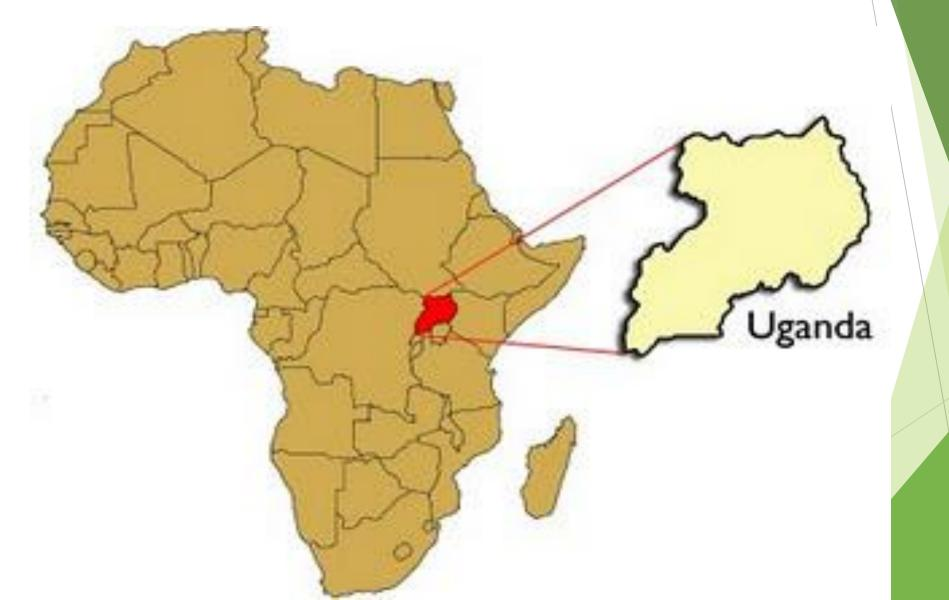
<u>Research Assistants:</u> Robert Otundo, John Mburu, Ms. Claris Riungu

## Project ieTW4/1010: Study Sites in Uganda

A Graphic Representation of the Following:

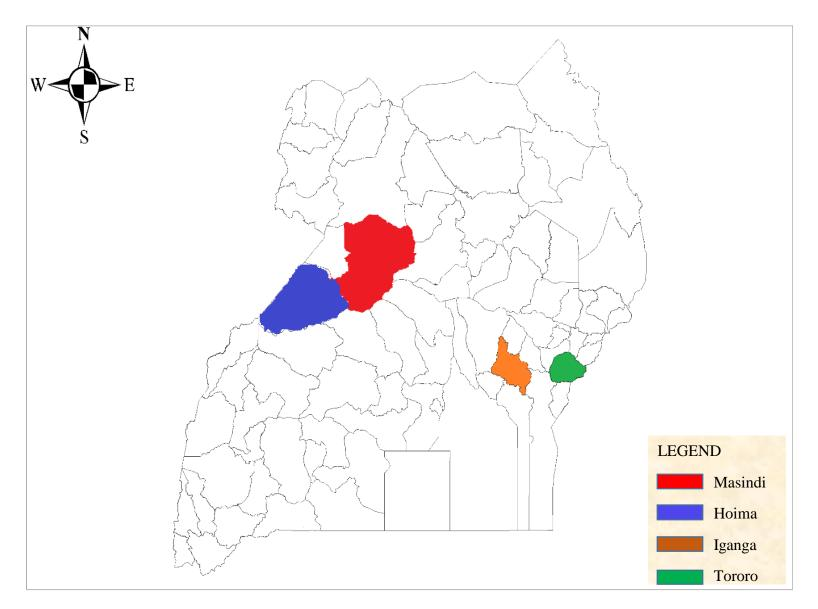
- > Districts in Uganda that are included in 3ie study
- > The randomly selected sub-counties (16 in total)
- Sub-counties allocated to treatment and control groups
- > The location of randomly selected households
- > The location of demonstration plots by Pearl Seed Ltd (U)
- Location of venues for Focus Group Discussions (FGDs)
- Location of Agro-dealer stores
- Location of radio stations which aired promotions on selected seed varieties and talk shows by Pearl Seed Company
- > Distance (km) of the farthest farmer (using the nearest motorable road)
  - > to the demonstration plots
  - > to the Agro-dealer store

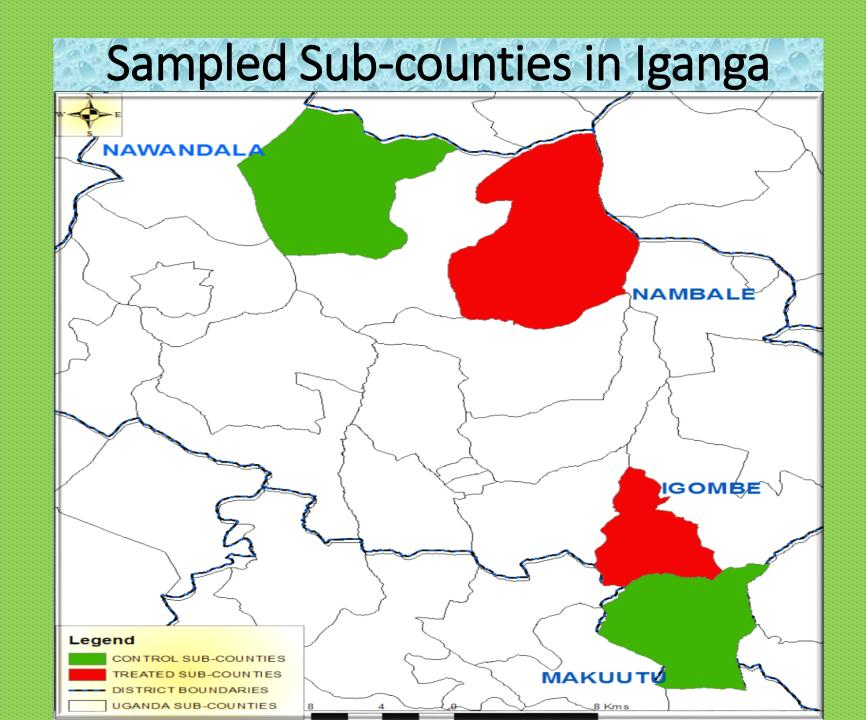
### UGANDA IN AFRICA MAP

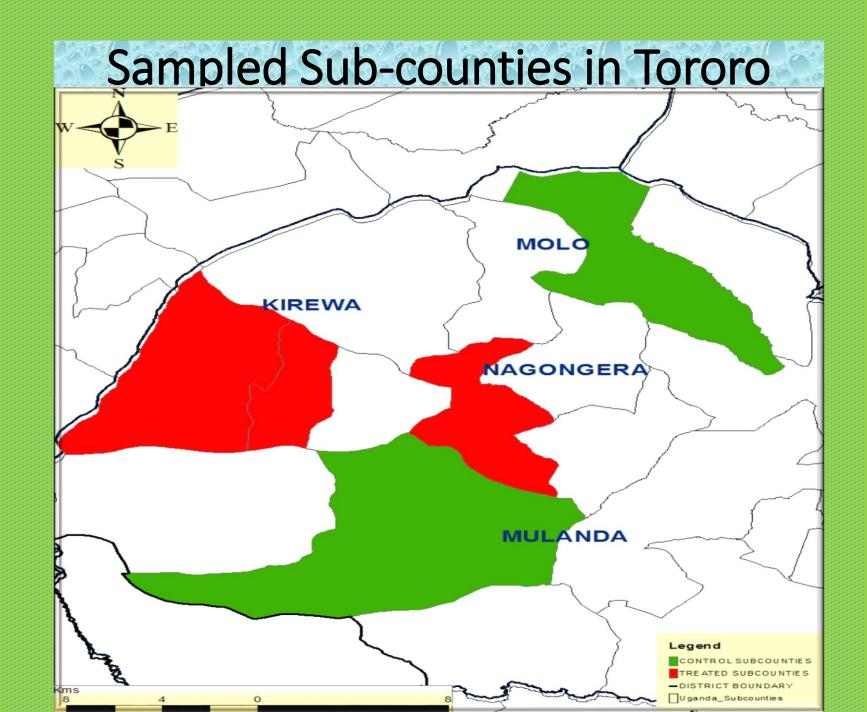


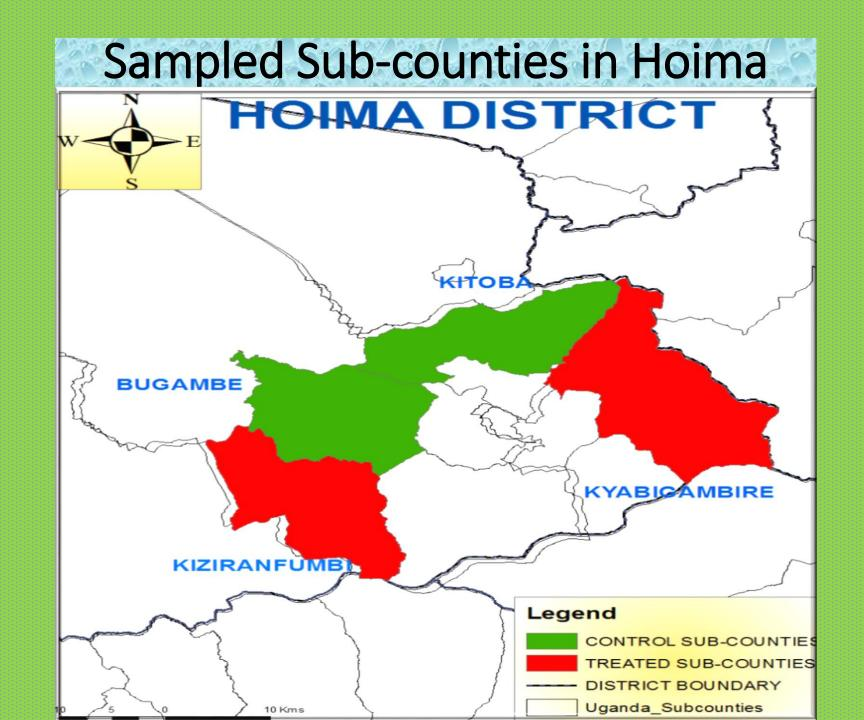


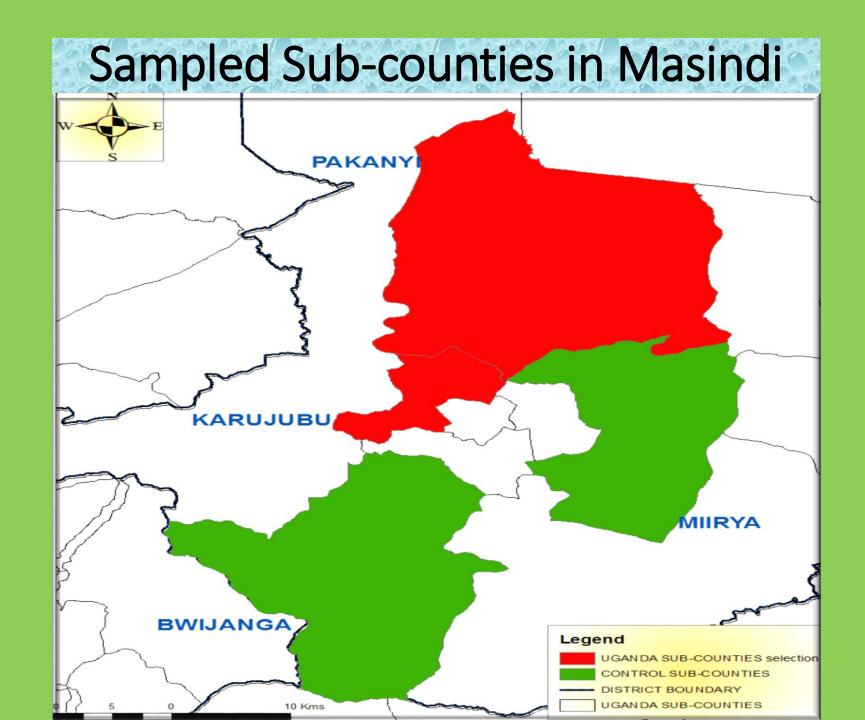
# Study Districts in Uganda

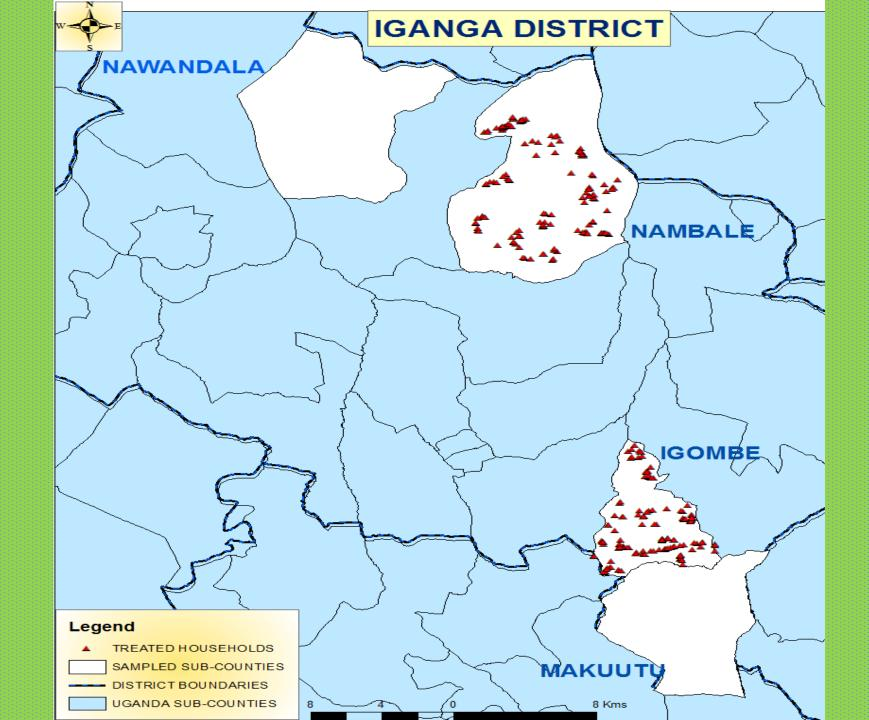


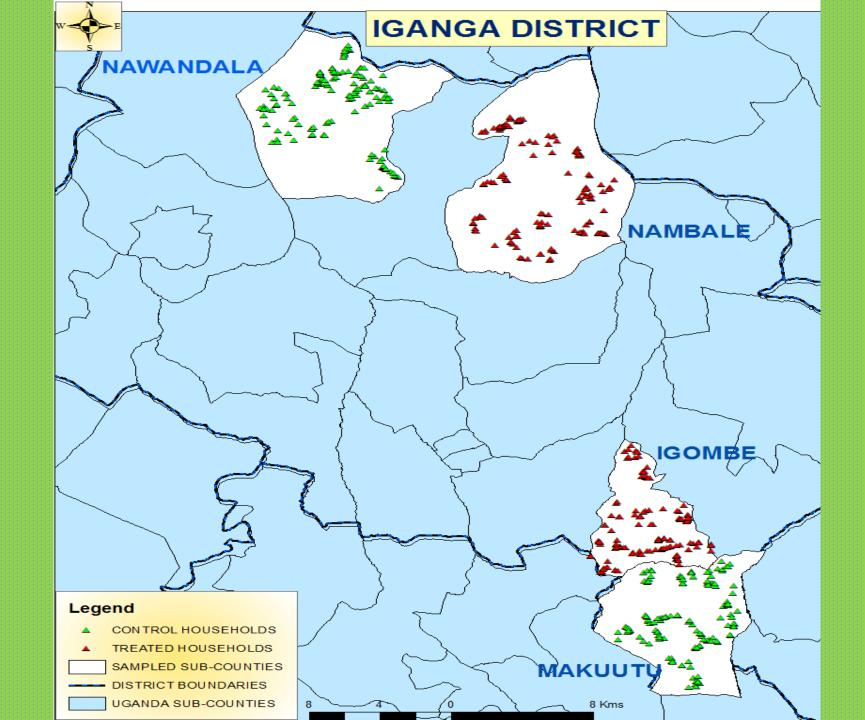


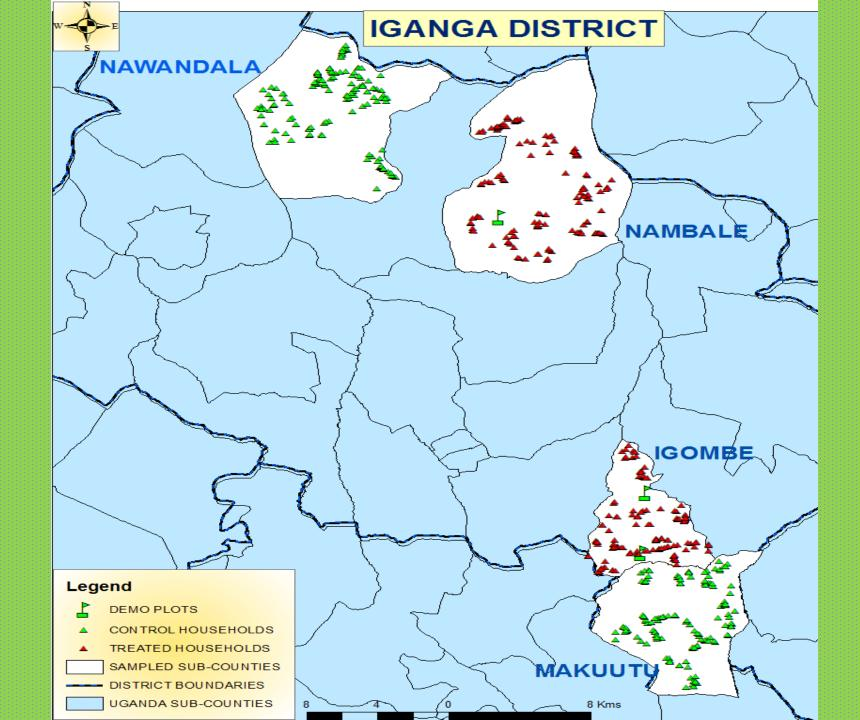


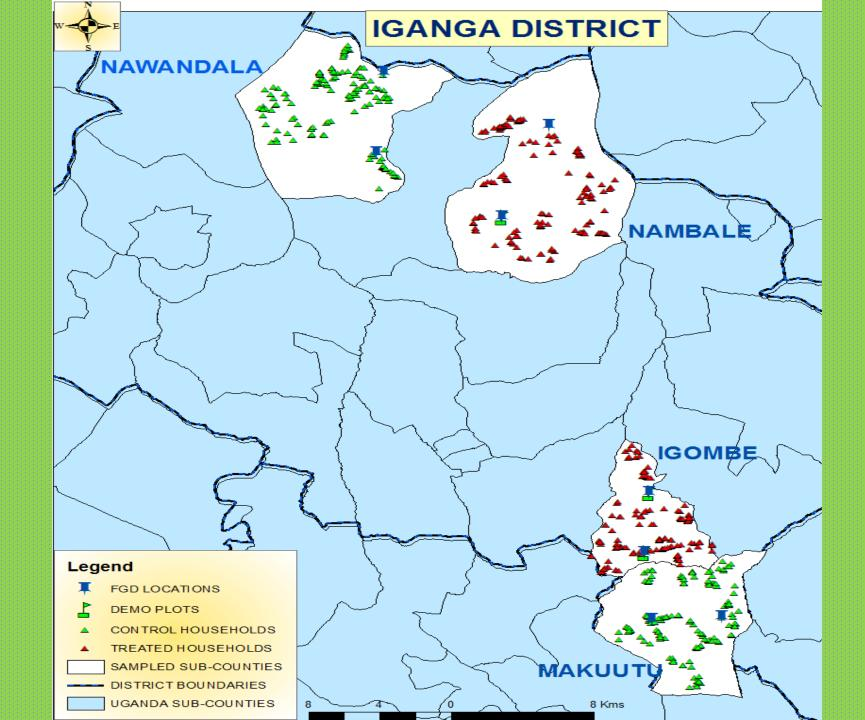


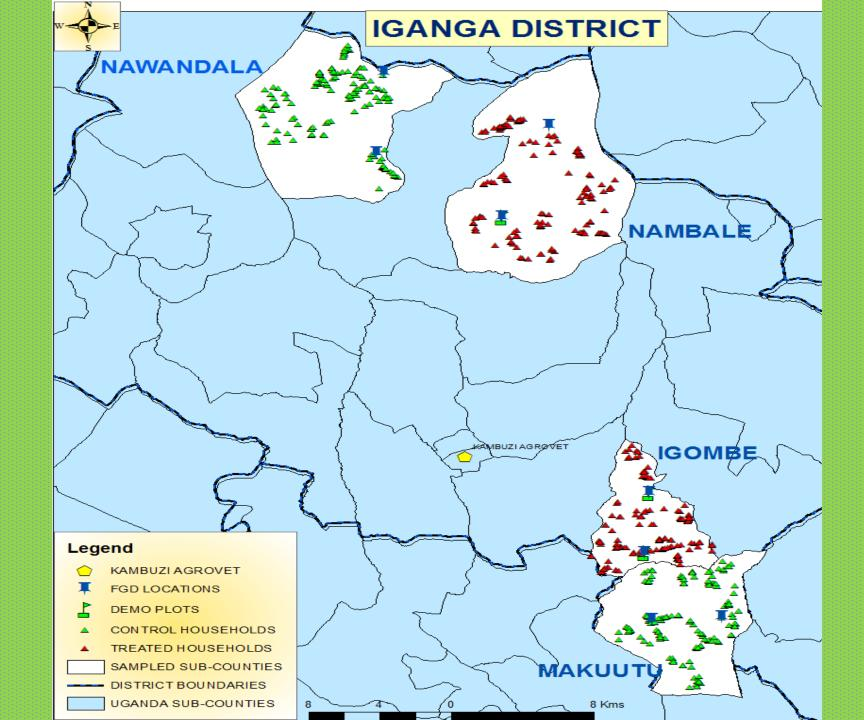


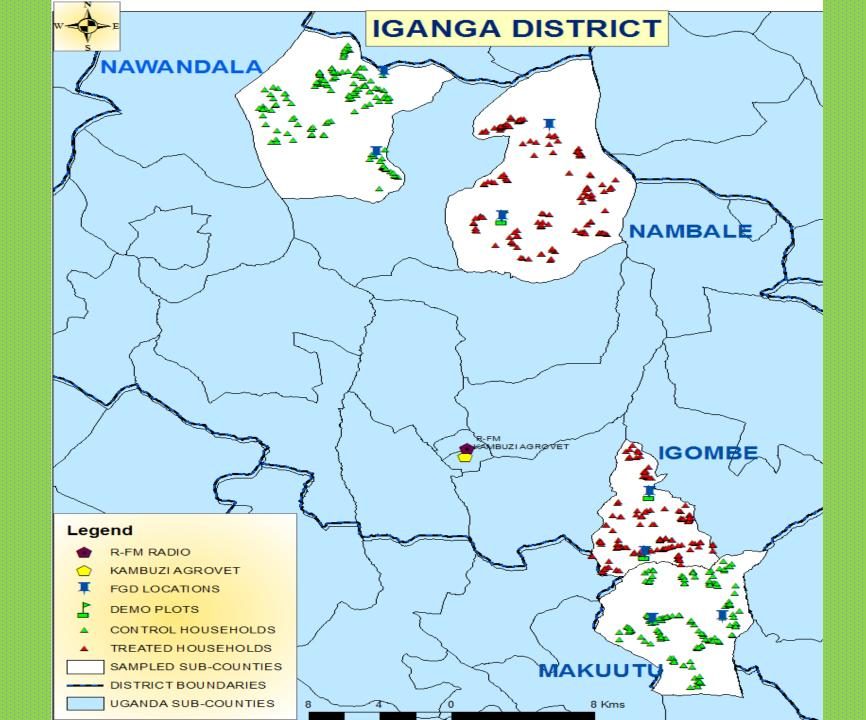


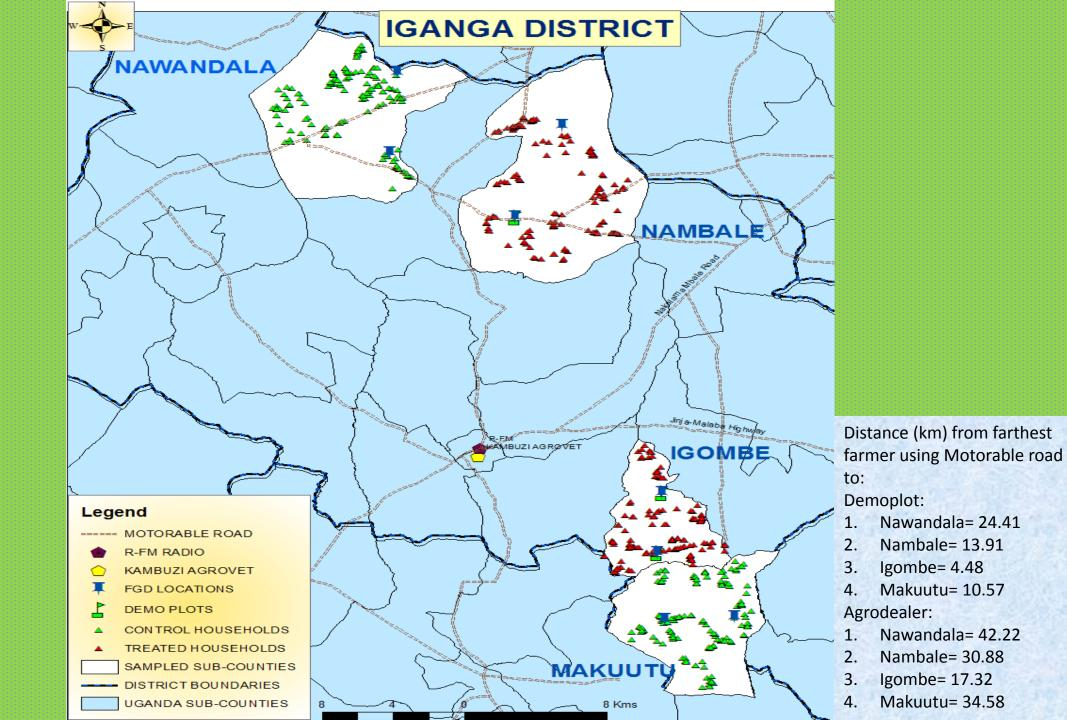


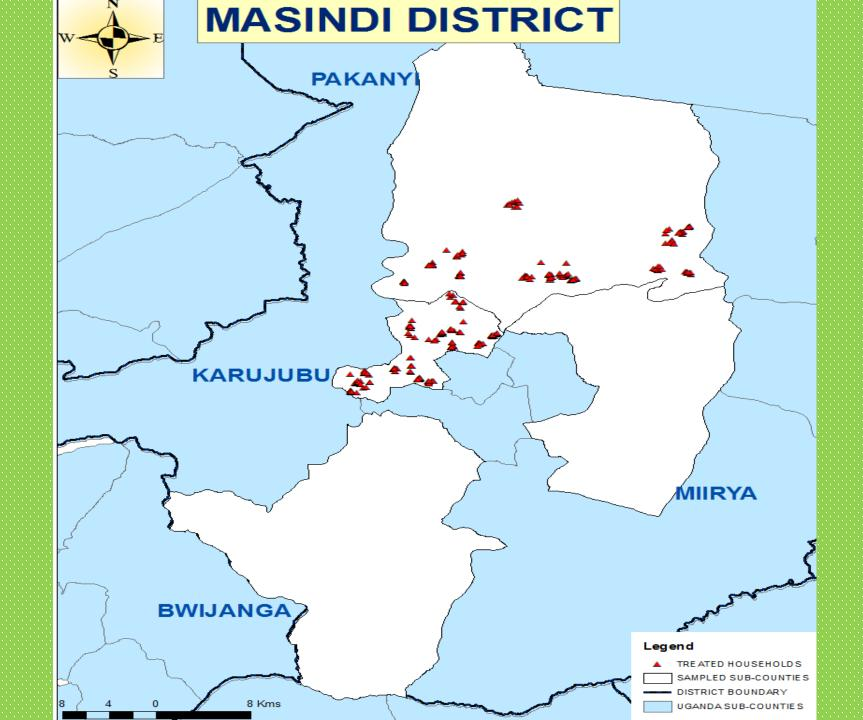


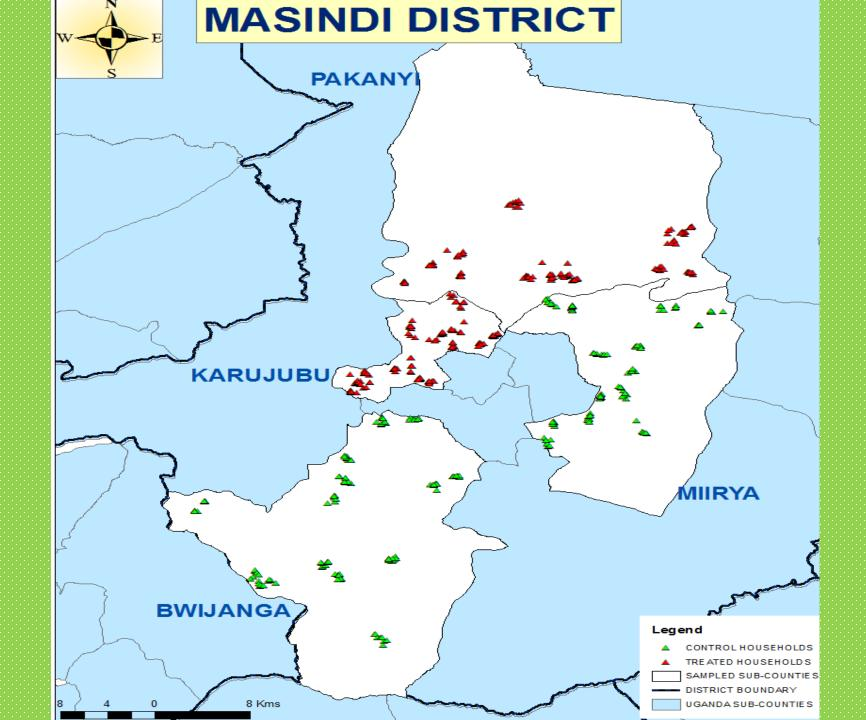


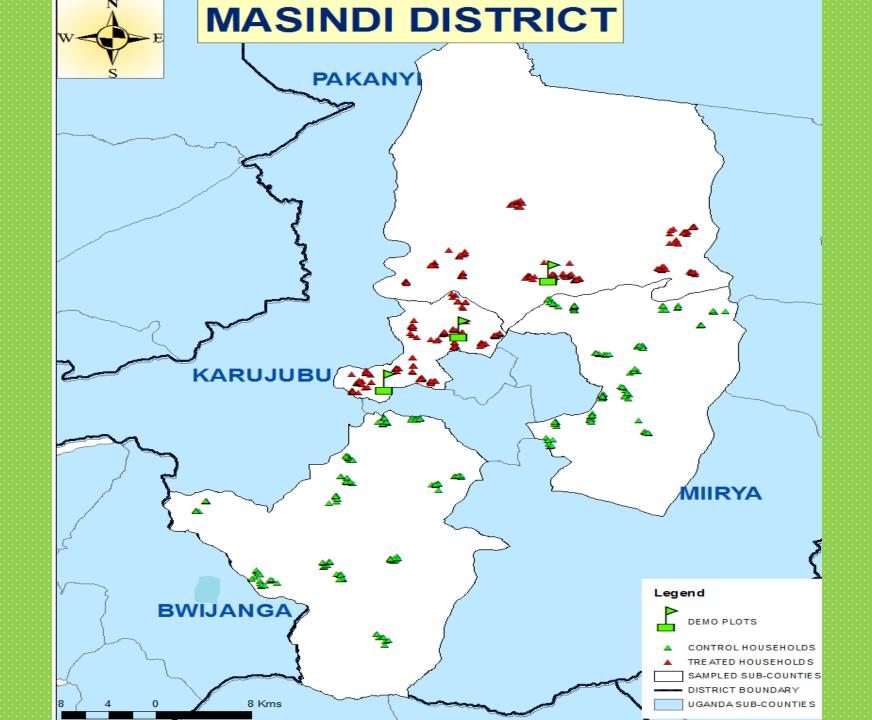


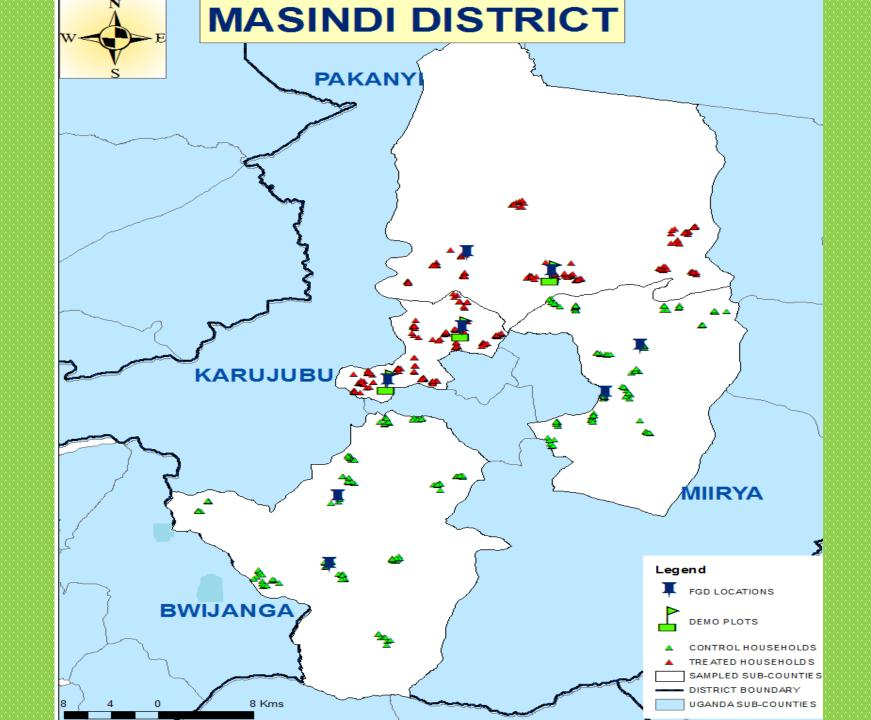


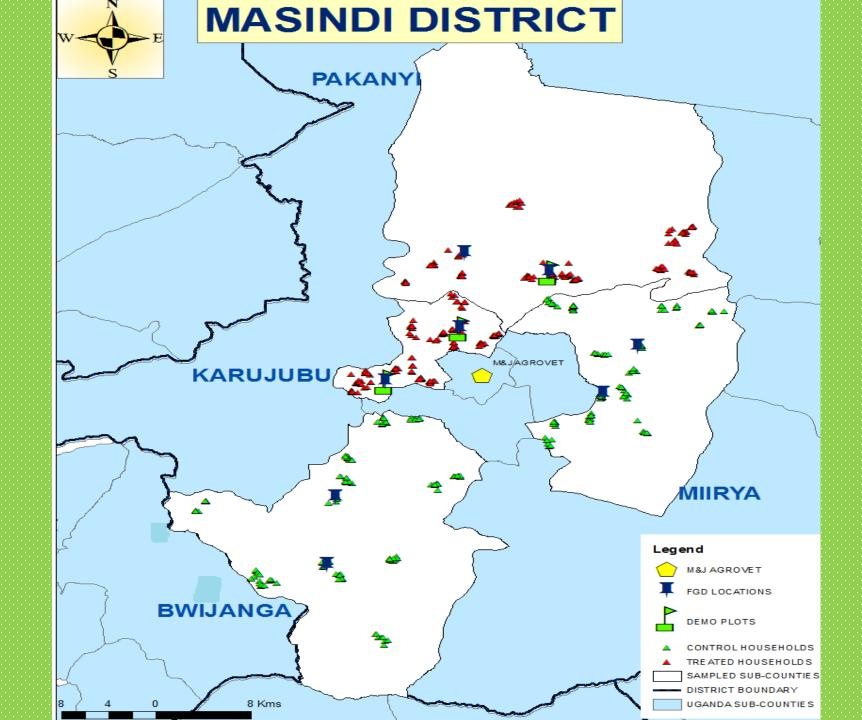


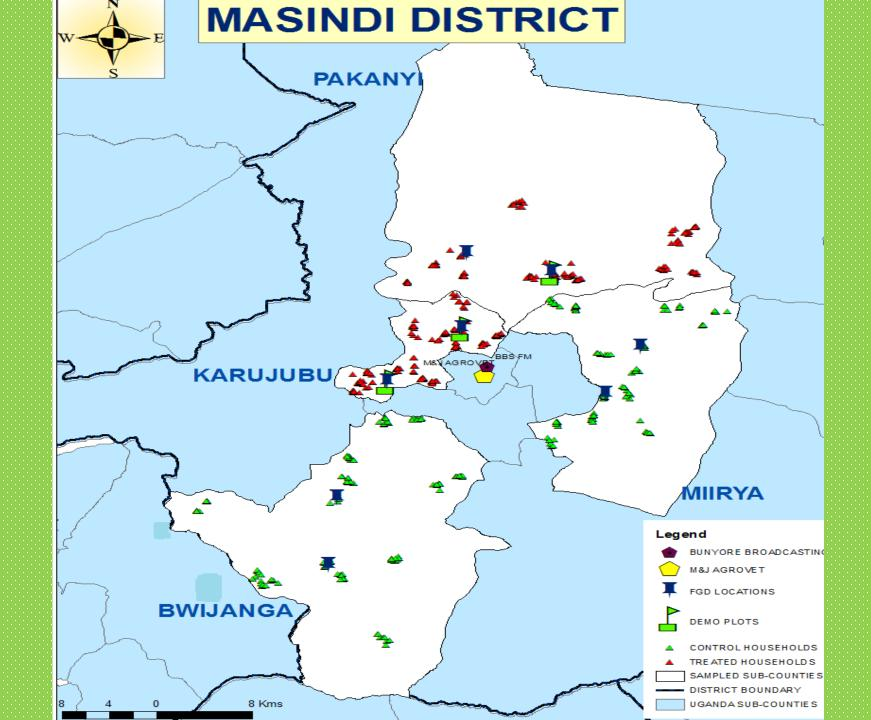


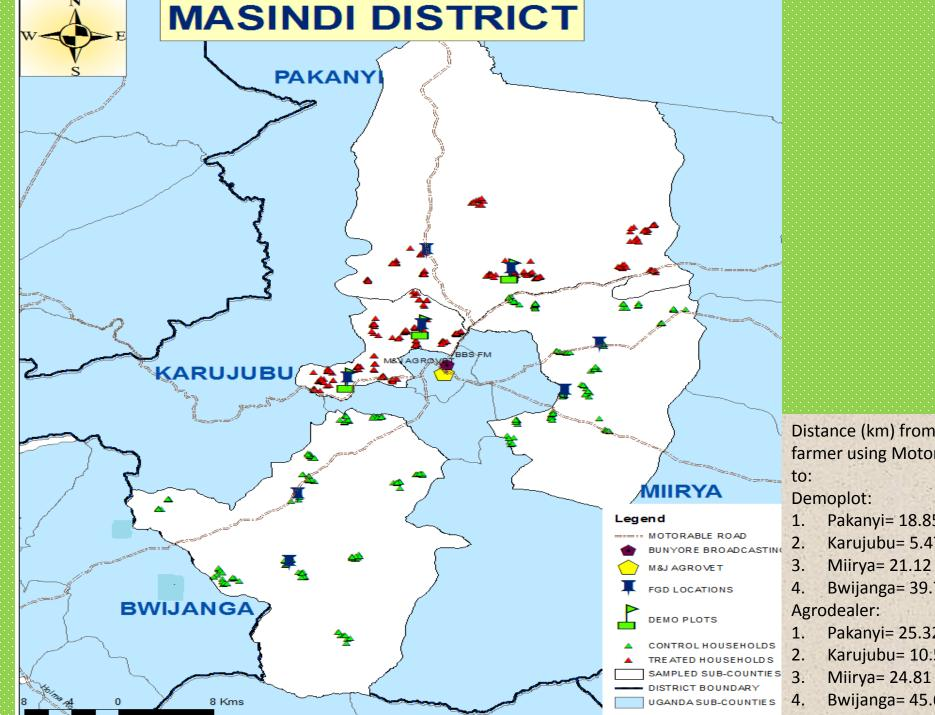








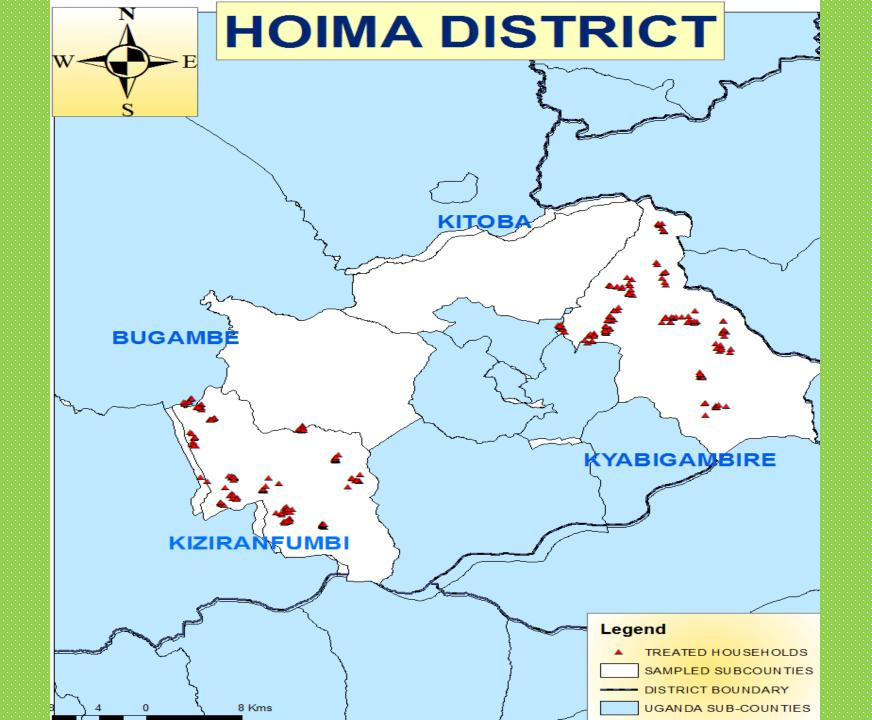


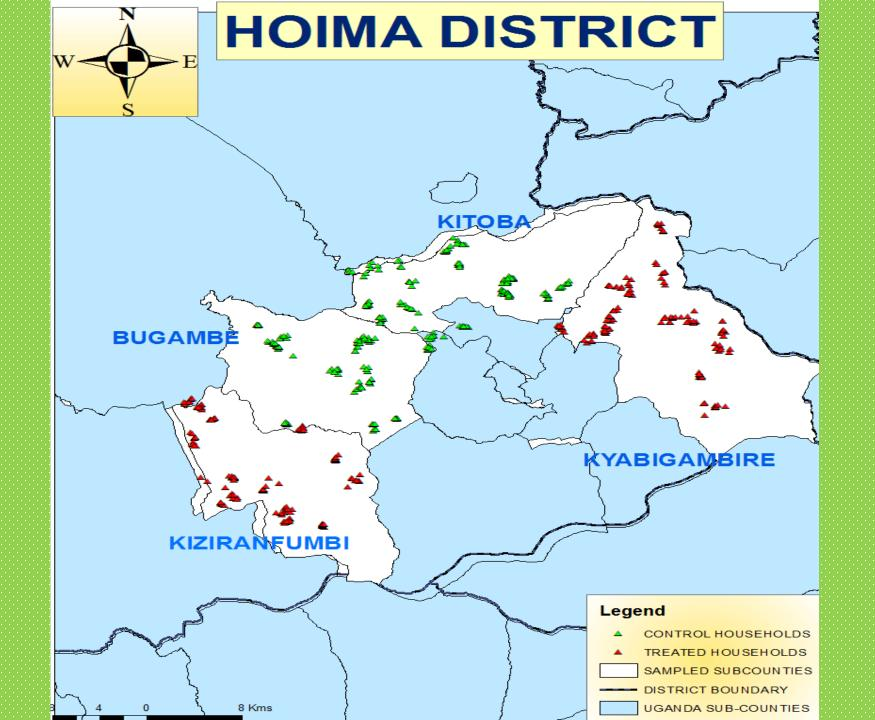


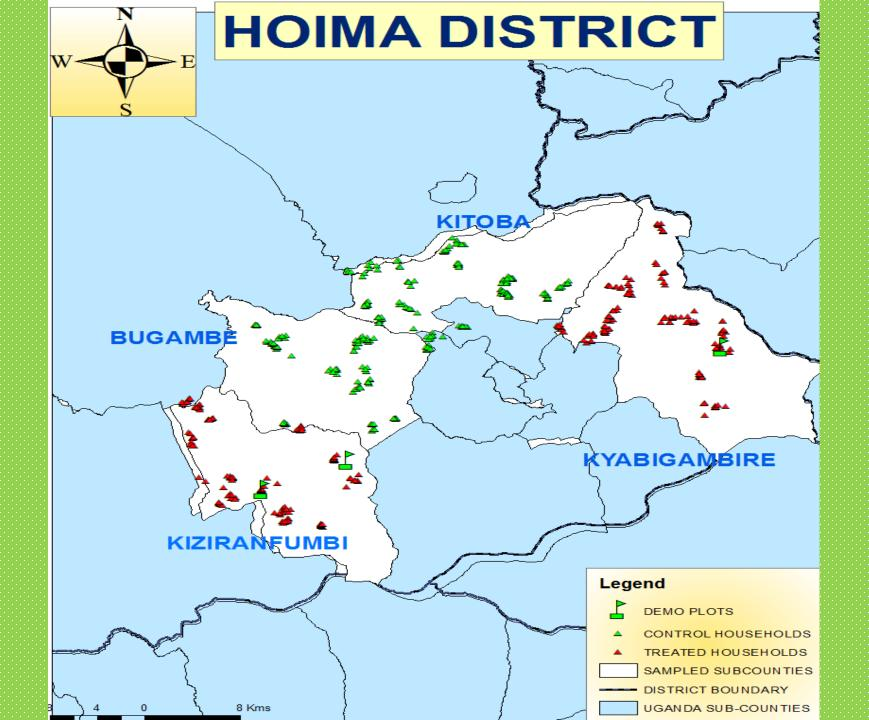
Distance (km) from farthest farmer using Motorable road

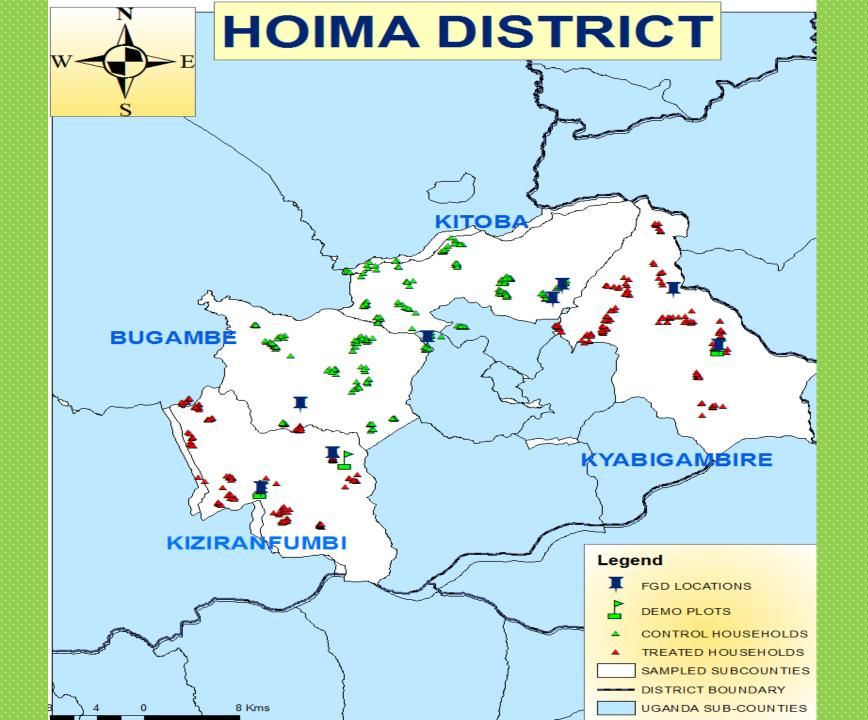
- Pakanyi= 18.85
- Karujubu= 5.47
- Miirya= 21.12
- Bwijanga= 39.74
- Pakanyi= 25.32
- Karujubu= 10.50

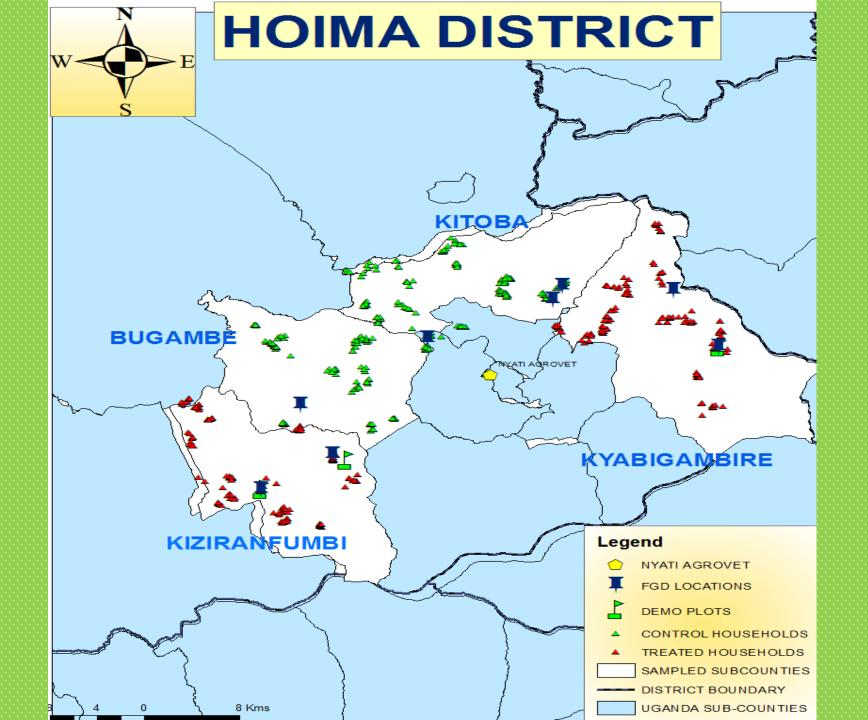
- Bwijanga= 45.62

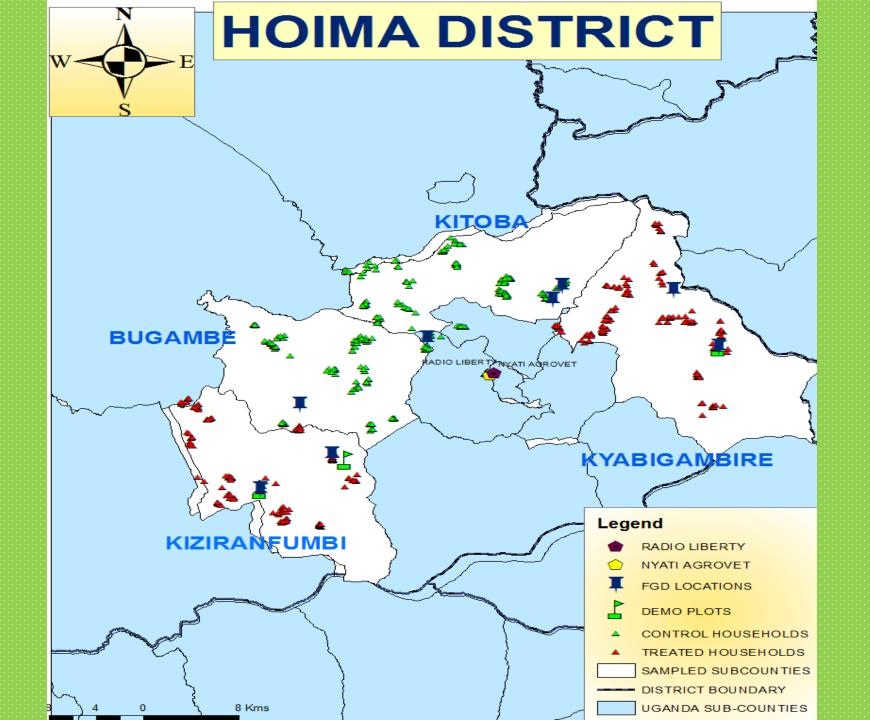


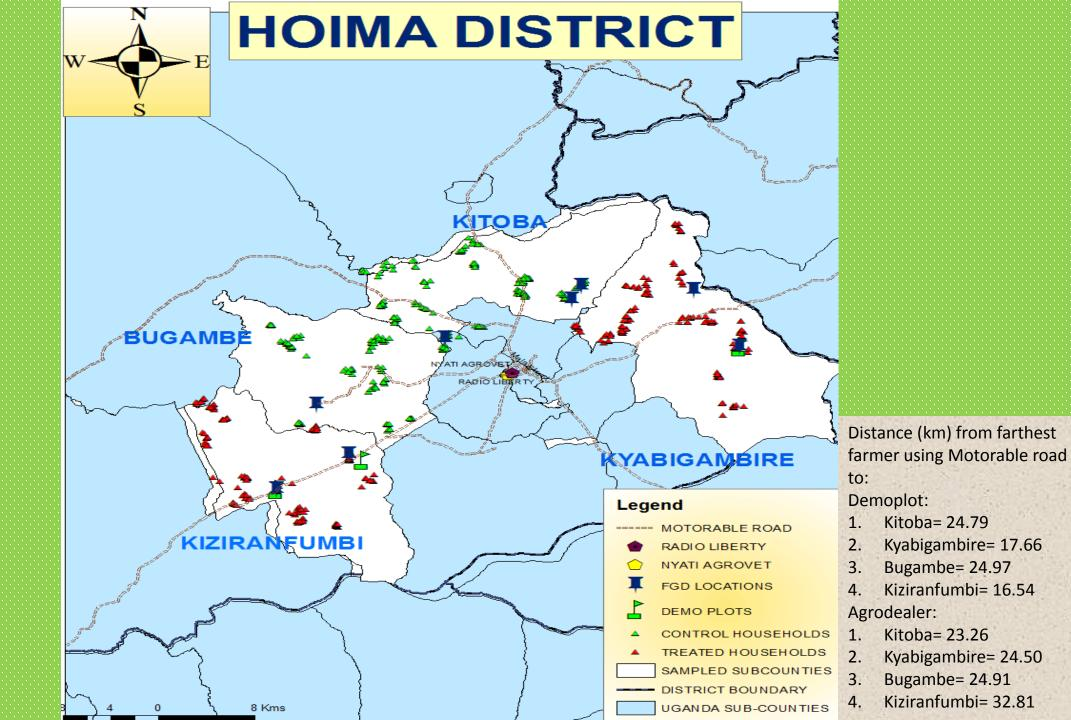


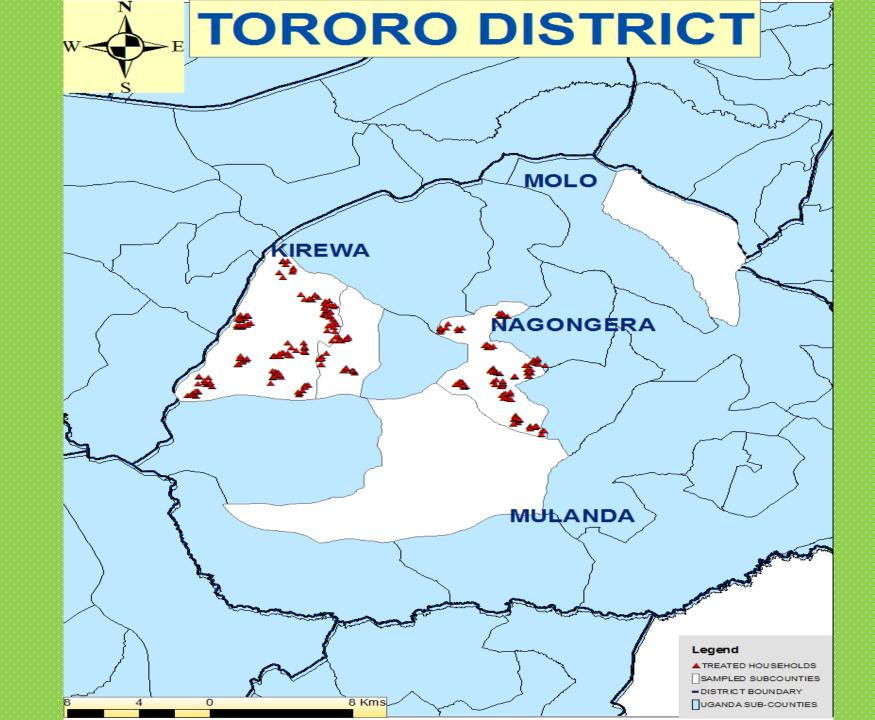


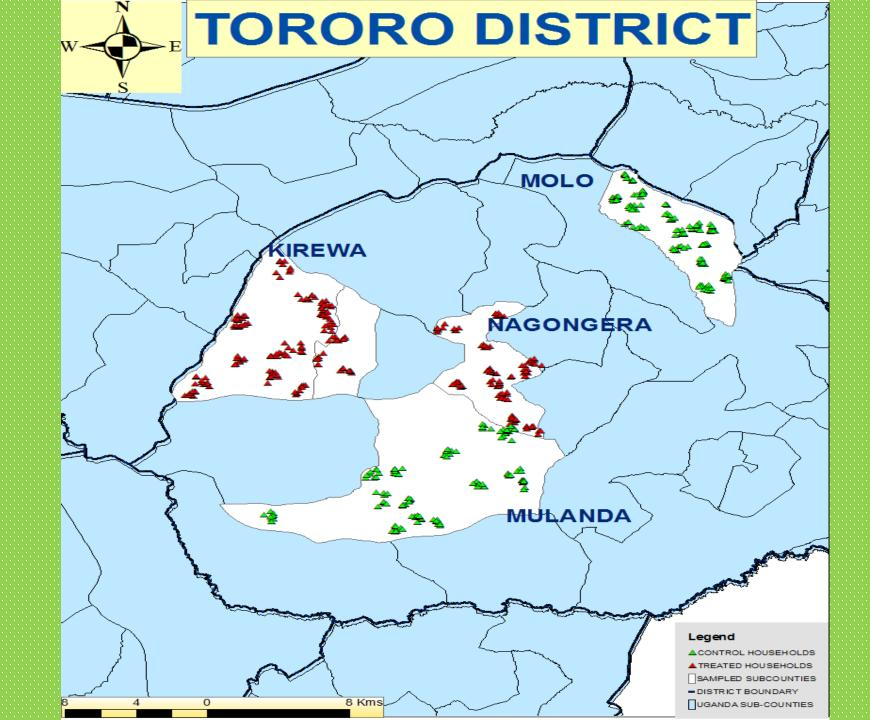


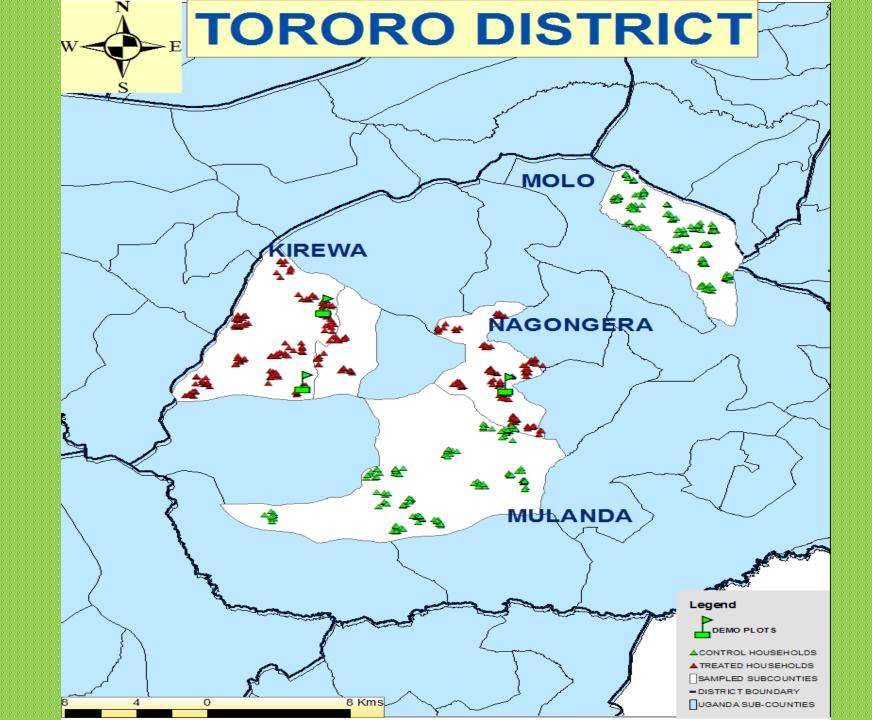


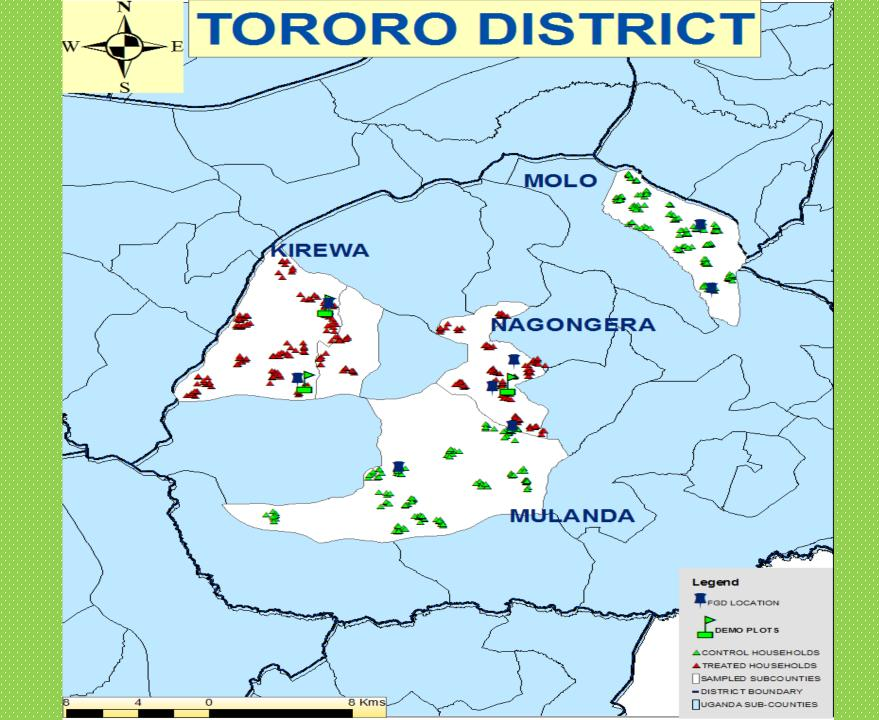


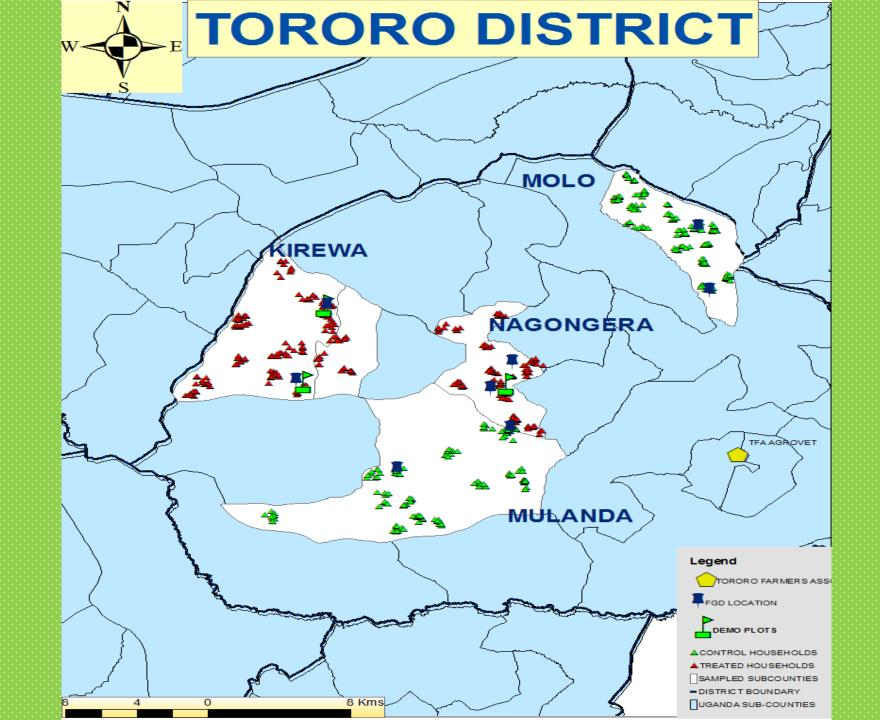


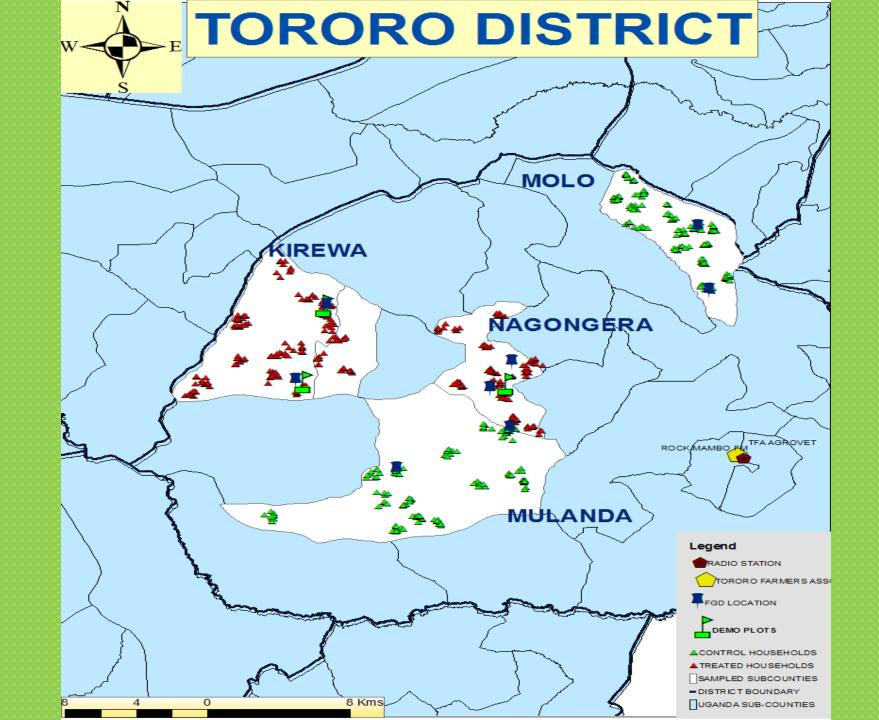


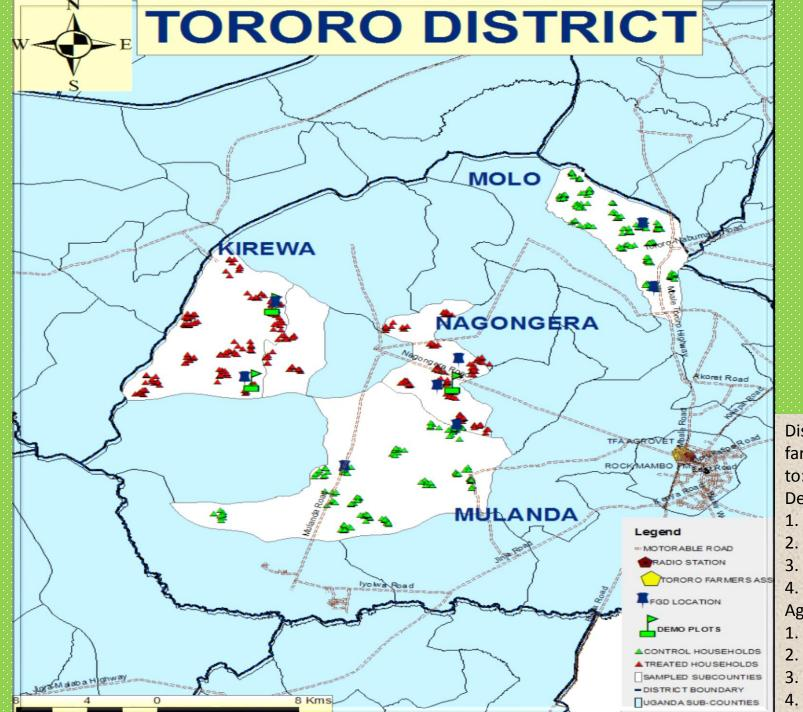












Distance (km) from farthest farmer using Motorable road to: Demoplot: 1. Molo= 19.20 2. Nagongera= 6.80 3. Mulanda= 27.11 4. Kirewa= 7.0 Agrodealer: 1. Molo= 25.15 2. Nagongera= 20.47 3. Mulanda= 41.20 4. Kirewa= 32.0